

Trumbull County Historical Society

A Key to Our Past Phone: 330-394-4653 Email: info@trumbullcountyhistory.org www.trumbullcountyhistory.org


328 Mahoning Ave NW Warren, Ohio 44483

Trumbull County Historical Society Final Report

Ohio Historical Records Advisory Board Grant Digitization of Old Mahoning Cemetery Records

Summary of Project

The Trumbull County Historical Society (TCHS) has successfully completed its objectives for the OHRAB grant, which included the digitization and cataloging of 699 pages of a general index, 109 pages of a Veterans index, 168 film strips, 6 floppy disks, and approximately 700 photographs. These materials, received from the Trumbull County Genealogical Society, were cataloged to preserve the historical record of the Old Mahoning Pioneer Cemetery in Warren, Ohio. Two-thirds of the general index has been entered into the CatalogIT database, making this vital information accessible to the public. Additionally, we created a new webpage dedicated to the cemetery, with plans to expand it through an ArcGIS StoryMap, set for completion in 2026.




Intern and Volunteer Contributions

India Gatts, the project intern, dedicated over 200 hours to completing the inventory and cataloging of the entire collection. She worked extensively with the materials received from the Genealogical Society, ensuring that all items were meticulously hand-cataloged. She also began entering the data into CatalogIT, where two-thirds of the general index is now available to the public. India conducted research on the cemetery and its interred individuals, uncovering details from newspaper articles, land deeds, and online references. This research contributed to a Halloween cemetery tour that drew public interest and engagement.

Volunteer efforts supported the project with the development of a new self-guided walking tour pamphlet, designed to highlight significant landmarks and the contributions of individuals buried in the cemetery. Volunteers also organized cemetery cleanup events, which led to the removal of over 100 bags of leaves and the discovery of previously hidden headstones.


Digital and Public Engagement Outputs



New Walking Tour Pamphlet

A volunteer has spent roughly 25 hours working on a new selfguided walking tour pamphlet for the Old Mahoning Cemetery. Using the grant funds, we purchased brochure а new holder for the cemetery to replace the weathered wooden box previously used to house an old walking tour guide. The new walking tour pamphlets will be freely available to those who visit the cemetery any time of year.

A new walking tour pamphlet for Old Mahoning Cemetery provides visitors with а structured, informative guide to the site's significant landmarks and stories. By highlighting the lives and contributions of those buried there, the pamphlet helps foster a deeper connection to the community's heritage, encourages exploration, and ensures that these individuals' legacies are remembered and celebrated by both locals and visitors.

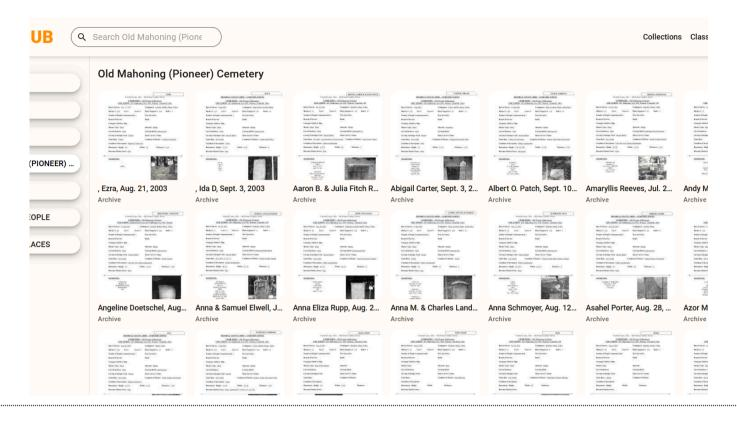




Digital and Public Engagement Outputs Cont.

Digital Database: Cemetery records have been digitized and integrated into our online collection database for public access.

Database link: https://hub.catalogit.app/929/folder/e58e5290-646c-11ef-a938-4b01ba765425



Website Integration:

A dedicated page for the cemetery has been created and will be continuously updated with further research and project advancements, such as the upcoming ArcGIS StoryMap.

Webpage link:

https://www.trumbullco untyhistory.com/oldmahoning-pioneercemetery/



Per Trumbull County History, Howland Twp, page 207, John and Sally Adgate and family were the first settlers in the township, Find a Grave Learn More

Project Publicity

Along with the OHRAB grant-funded project to digitize the cemetery records, we are also working on cleaning up the cemetery and conducting a ground penetrating radar (GPR) scan to search for unmarked graves. Dr. Matt O'Mansky from Youngstown State University has volunteered his time and equipment to conduct the GPR scan. TCHS began clean-up davs at Pioneer hosting Cemetery starting in May. Since then, we have removed over 100 bags of leaves from the cemetery, which has allowed us to uncover hidden headstones that haven't been seen in years.





FOR IMMEDIATE RELEASE: Ground Penetrating Radar to be Conducted at Pioneer Cemetery Contact: Savannah Moss, Collections & Research Manager (330) 394-4653 or <u>savannah@trumbullcountyhistory.org</u>

WARREN, OH—The Trumbull County Historical Society is excited to announce a groundbreaking project at the Old Mahoning (Pioneer) Cemetery in Warren. Dr. Matt O'Mansky, a professor of Anthropology at Youngstown State University, is leading an innovative effort to map and uncover hidden headstones using ground-penetrating radar (GPR).

Pioneer Cemetery, a historical gem in Warren, holds the final resting places of many of the area's early settlers. The first burial there is recorded in 1804. Over the years, some headstones have become weathered, shifted, or buried, obscuring the complete historical record of the cemetery. Dr. O'Mansky's efforts aim to address this by using state-of-the-art GPR technology to accurately locate all existing headstones, including those that are currently covered and unseen.

This project is not only significant for historical preservation but also for enhancing the educational and cultural understanding of Warren's heritage. By mapping out the headstones, the Trumbull County Historical Society aims to create more detailed records and potentially discover new historical information about the early residents of the area.

The community is invited to follow the progress of this project, which promises to shed new light on Warren's rich past. For updates and more information, please visit the Trumbull County Historical Society's website and social media channels.



Articles:

"Uncovering history at the Old Pioneer Cemetery in Warren"

May 30, 2024; Kaitlyn McCarthy <u>https://www.wfmj.com/story/50849783/uncovering-</u> <u>history-at-the-old-pioneer-cemetery-in-warren</u>

"Project Aims to Identify Graves at Pioneer Cemetery"

May 31, 2024; George Nelson <u>https://businessjournaldaily.com/project-aims-to-</u> identify-graves-at-pioneer-cemetery/

"Radar to zone in on hidden gravestones"

May 31, 2024; Mason Cole <u>https://www.tribtoday.com/news/local-</u> <u>news/2024/05/radar-to-zone-in-on-hidden-gravestones/</u>



Project Expenses

Expense	Amount	
Intern	\$2500.00	
Epson Perfection V850 Pro Photo Scanner	\$1278.80	
Archival Photo Storage Box (x2)	\$130.80	
Samsill 500 Pack Archival Sheet Protectors	\$38.98	
4" by 6" Photo Sleeves (x4)	\$34.00	
RingFolio Box Binder 2.5" (x3)	\$170.10	
35mm Film Storage Kit (x2)	\$136.50	
Shelf	\$80	
Walking Tour Brochure (500 count)	\$177.83	
Outdoor Brochure Holder	\$22.99	
TOTAL:	\$4570.00	

Ohio Historical Records Advisory Board National Historical Records & Publications (NHPRC) State and National Archival Partnership (SNAP) Grants Regrant Program			
Salaries and Wages	Grant Funds	Matching Funds	Total
Intern	\$2,500.00		\$2,500.00
Authorizing Official (Meghan Reed, 5% of her time)		\$1,900.00	\$1,900.00
Project Manager (Savannah Moss, 20% of her time)		\$5,250.00	\$5,250.00
Collections Manager (Kate Pfouts, 30% of her time)		\$7,000.00	\$7,000.00
Subtotals: Salaries and Wages	\$2,500.00	\$14,150.00	\$16,650.00

Future Plans:

TCHS intends to continue its commitment to the cemetery's preservation through ongoing research, digital updates, and community programming. The ArcGIS StoryMap initiative will provide an interactive historical experience, further enriching public engagement with this historical site. TCHS has also created community partnerships with other organizations through this project to hold annual clean-up days at the Cemetery.

We are grateful to the OHRAB for the funding and support that made this project possible, ensuring the preservation and accessibility of an important piece of Ohio's history for future generations.

